NORTHWEST MUNICIPAL CONFERENCE

1600 East Golf Road, Suite 0700 Des Plaines, Illinois 60016 (847) 296-9200 • Fax (847) 296-9207 www.nwmc-cog.org



A Regional Association of Illinois Municipalities and Townships Representing a Population of Over One Million

MEMBERS

Antioch
Arlington Heights
Bannockburn
Barrington
Bartlett
Buffalo Grove
Deer Park
Deerfield
Des Plaines
Elk Grove Village
Evanston
Fox Lake

Northwest Municipal Conference
Transportation Committee
Agenda
February 27, 2020
8:30 a.m.
NWMC Offices
1600 East Golf Road, Suite 0700
Des Plaines, IL 60016
(map/parking permit attached)

I. Call to Order/Introductions

Highland Park
Hoffman Estates
Kenilworth
Lake Bluff

Glencoe

Glenview Grayslake Hanover Park

Lake Bluff
Lake Forest
Lake Zurich
Libertyville
Lincolnshire
Lincolnwood

Lincolnshife
Lincolnwood
Morton Grove
Mount Prospect
Niles
Northbrook
Northfield

Northfield Township
Palatine
Park Ridge
Prospect Heights
Rolling Meadows
Schaumburg
Skokie
Streamwood
Vernon Hills

Streamwood Vernon Hills West Dundee Wheeling Wilmette Winnetka President Daniel DiMaria

Vice-President Kathleen O'Hara Lake Bluff

Morton Grove

Dan Shapiro Deerfield *Treasurer* Ray Keller

Secretary

Executive Director Mark L. Fowler

Lake Zurich

II. Approval of January 23, 2020 Meeting Minutes (Attachment A)

Action Requested: Approval

III. NWMC Multimodal Transportation Plan Presentation (Attachment B)

Staff will present on the final version of the Conference's Multimodal Plan, how it is structured, and steps NWMC communities can take toward implementation. *Action Requested:* Informational/Discussion

IV. Legislative Issues (Attachment C)

Staff will provide an update on potential bills of interest in Springfield.

- HB 4248: Grade Crossing Protection
- SB 2303/SB 2963: Local Road; Police Vehicle
- SB 3183: Bicycle Pedestrian Ways
- SB 3555: Rules of Road Bicycles

Action Requested: Discussion

V. Local Surface Transportation Program (STP-L) Update

Staff will provide an update on the status of the STP-L program for the remainder of the fiscal year.

Action Requested: Informational/Discussion

VI. Agency Reports

- a. CMAP
- b. Cook County Department of Transportation and Highways
- c. IDOT Highways
- d. Illinois Tollway
- e. Metra
- f. Pace
- g. RTA

VII. Other Business

VIII. Next Meeting

The next meeting of the NWMC Transportation Committee will be held on March 26, 2020, 8:30 a.m. at NWMC Offices.

IX. Adjourn

NORTHWEST MUNICIPAL CONFERENCE

1600 East Golf Road, Suite 0700 Des Plaines, Illinois 60016 (847) 296-9200 • Fax (847) 296-9207 www.nwmc-cog.org



A Regional Association of Illinois Municipalities and Townships Representing a Population of Over One Million

MEMBERS

Antioch
Arlington Heights
Bannockburn
Barrington
Bartlett
Buffalo Grove
Deer Park

Deerfield Des Plaines Elk Grove Village Evanston

> Fox Lake Glencoe Glenview

Grayslake Hanover Park

Highland Park
Hoffman Estates
Kenilworth

Lake Bluff
Lake Forest
Lake Zurich

Libertyville Lincolnshire Lincolnwood

Morton Grove Mount Prospect Niles

Northbrook Northfield

Northfield Township Palatine

Park Ridge Prospect Heights Rolling Meadows

Schaumburg
Skokie
Streamwood

Vernon Hills Wheeling

Wilmette Winnetka

President
Arlene Juracek
Mount Prospect

Vice-President Daniel DiMaria Morton Grove

Secretary
Kathleen O'Hara
Lake Bluff

Treasurer Ghida Neukirch Highland Park

Executive Director Mark L. Fowler Northwest Municipal Conference
Transportation Committee
Minutes
January 23, 2020
8:30 a.m.
NWMC Offices
1600 E. Golf Road, Suite 0700
Des Plaines, IL 60016

Members Present

Joan Frazier, President, Village of Northfield, Co-Chair

Bob Benton, Trustee, Village of Deerfield

Jeff Brady, Director of Community Development, Village of Glenview Ramesh Kanapareddy, Director of Public Works, City of Highland Park

Mike Zadel, Trustee, Village of Mount Prospect Matt Farmer, Village Engineer, Village of Northbrook Bob Israel, Trustee, Village of Northbrook (via phone)

Matt Morrison, Assistant Public Work Director, Village of Northbrook

Lou Arrigoni, Senior Engineer, City of Park Ridge

Peter Falcone, Assistant to the City Administrator, City of Prospect Heights

Lara Sanoica, Alderman, City of Rolling Meadows

Tom Dailly, Mayor, Village of Schaumburg

Karyn Robles, Director of Transportation, Village of Schaumburg Mark Janeck, Director of Public Works, Village of Wheeling

Tim Frenzer, Village Manager, Village of Wilmette

Others Present

Sam Wright, Planner, Cook County Dept. of Transportation & Highways (CCDOTH)

Tim Milburn, Consultant, Green Ways 2 Go Katie Renteria, Community Relations, Metra Steven Andrews, Community Relations, Pace

Edith Makra, Environmental Initiatives Director, Metropolitan Mayor's Caucus

Larry Bury, Deputy Director, NWMC

Kendra Johnson, Program Associate for Transportation, NWMC Matthew Pasquini, Program Associate for Transportation, NWMC

I. Call to Order/Introductions

President Frazier called the meeting to order at 8:29 a.m. and those present introduced themselves.

II. Approval of December 5, 2019 Meeting Minutes

Mr. Kanapareddy moved approval of the December 5, 2019 meeting minutes. Trustee Zadel seconded the motion, which was unanimously approved.

III. Metropolitan Mayors Caucus (MMC) EV Ready Presentation

Ms. Makra provided background information about opportunities for municipalities to expand EV infrastructure. She noted that several

opportunities can be funded through Volkswagen settlement funds and the state capital bill. Ms. Makra then discussed how the MMC is developing an EV Ready guide to help municipalities plan for the future and hopes to create a recognition program similar to the SolSmart program administered by the MMC.

Mr. Milburn then discussed different types of electric vehicles and the development and advancement of electric vehicle supply equipment. He shared technical information about what is required to set up charging stations and other considerations municipalities need to make regarding placement, enforcement and financing.

After their overviews, both Ms. Makra and Mr. Milburn engaged in a listening session to solicit feedback and answer questions from members of the committee to help develop their EV Ready guide. They sought feedback on topics including: planning considerations; development; building codes and permitting; pricing and finance; and, information and training.

IV. NWMC Multimodal Plan Update

Ms. Johnson provided an update on the Multimodal Plan and the next steps in its development. She noted that the timeframe was shifted one month as the project lead had to tend to personal matters. In the meantime, she said the project team has published a map of sidewalk gaps within NWMC service territory as well as a draft street design tool box which will be made available for comment in early February.

V. Agency Reports

- A. CMAP Written report provided.
- B. CCDOTH Mr. Wright announced the availability of \$8.5 million in Invest in Cook funds. The County is currently accepting applications until March 13 and is hosting public information sessions and a webinar about how to apply for the funds.
- C. Metra Ms. Renteria informed the committee that the Rebuild Illinois capital funding package resulted in \$1.2 billion for Metra to invest in their rail cars and locomotives. They have published a public survey to solicit feedback about what features and amenities riders would like included in the new cars.
- D. Pace Mr. Andrews reminded the committee of public hearings that will begin next week and last until February 13. The hearings are intended to obtain feedback from members of impacted communities on the route changes proposed in the North Shore Coordination Plan.

VI. Other Business

No other business.

VII. Next Meeting

President Frazier noted the next meeting would take place on Thursday, February 27, 2020 at 8:30 a.m. at NWMC Offices.

VIII. Adjourn

Mr. Kanapareddy moved to adjourn the meeting at 9:48 a.m. Trustee Benton seconded the motion, which was unanimously approved.

NWMC Multimodal Transportation Plan



What We'll Cover

- Overview of development process
- Structure & Content of the plan
- Timeline
- Additional resources

	PHASE	•				
	4	Current State	& Issue Id	entification		
		 Evaluate progress on priority bicycle corridors and identify potential new routes 	 Survey sidewalks along major roads and surrounding transit stations 	Analyze current conditions for people walking and biking to transit	Learn from the community and stakeholders about the current state	
Plan		Prioritization & Solution Development				
Development		Prioritize regional sidewalk bicycle gaps corridors	 Develop design and policy strategies to improve access to transit 	Conduct focus groups with transportation sta and partner agence		
	5	Implementation Strategies				
	5	 Build a toolbox of design, policy, and program solutions 	 Estimate costs for bicycle corridors 	 Develop fun matching so with projects 	urces	
		Develop & Refine the Plan				
	4	Develop a clear, compelling final Plan	Refine the Plan wit community and sta			
		Implement th	ie Plan!			

Project Team









Public Outreach and Engagement

- Steering Committee
- Surveys
- Social media & email communications
- ■Pop-up workshops
- NWMC Member Open House

Pop-up Workshops





Member Open House





C_{1}			_ 1	L.		_
St	-r	11	\sim	ГΙ	ırı	\Box
\mathcal{I}		u		L L	יוו	_

- Introduction
- ■Who we are, service area
- Purpose of the plan
- Existing ConditionsSurvey results
- Other data
- What We Heard
- Summary of public engagement

Structure (cont.)

- Improving Multimodal Connections
- ■Tools for street design
- ■Tools for programs and policies
- Implementation
- Priority bike corridors
- Priority sidewalk segments
- Resources for implementation

Existing Conditions

- Descriptions of existing regional trails
- ■Background on previous plans & progress
- Sidewalk assessment
- Transit access and use
- Travel modes and habits

Travel to Metra stations by NWMC Community



What We Heard

- Project brand and website
- ■Online engagement surveys
- ■Pop-up workshops
- Open House
- Toolkits
- Steering Committee





Improving Multimodal Connections

- Street Design Toolbox includes tools for:
- Traffic Calming
- Walking & Crossing the Street
- Biking
- ■Walking & Biking to Transit
- •Placemaking
- Loading/Unloading Freight

Street Design Toolbox: Walking & Crossing the Street




Improving Multimodal Connections (cont.)

- •Programs & Policies Toolbox includes tools for:
- ■Walking & Biking
- Transit
- ■Traffic Calming
- Parking
- Design
- Coordination

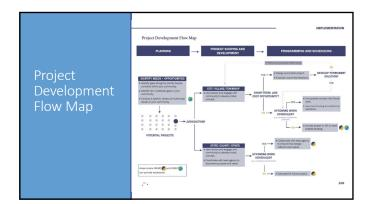
Implementation


- Priority bike corridor overview
- •Individual snapshots include:
- Map
- ■NWMC Communities
- Population, jobs, and crash data



Implementation (cont.)

- Sidewalk gap analysis overview
 Breakdown by individual communities
- Project development tips
- Maintenance policies
- Funding opportunities





Additional Resources www.nwmcmultimodalplan.org	Timeline Project team currently incorporating final revisions from Steering Committee Executive Board: March 4, 2020 Full NWMC Board: March 11, 2020	
■Kendra Johnson	 www.nwmcmultimodalplan.org All project deliverables Survey findings NWMC in the press Sidewalk Gap map 	
•kjohnson@nwmc-cog.org; 847-296-9200 ext. 131 •Matt Pasquini •mpasquini@nwmc-cog.org; 847-296-9200 ext. 128	Kendra Johnsonkjohnson@nwmc-cog.org; 847-296-9200 ext. 131Matt Pasquini	

NWMC Transportation Committee Thursday, February 27, 2020

Summary of Illinois General Assembly Bills for Consideration:

HB 4248: Grade Crossing Protection

Rep. Robyn Gabel

Synopsis: Amends the Motor Fuel Tax Law. Provides that the funds transferred each month to the Grade Crossing Protection Fund may go to the maintenance of safety treatments to deter trespassing. Deletes language providing that the Illinois Commerce Commission shall not order more than \$2,000,000 per year in Grade Crossing Protection Fund moneys for pedestrian walkways. Amends the Illinois Vehicle Code. Allows the Illinois Commerce Commission, after a hearing or by stipulated agreement, to authorize and order the terms of installation, operation, maintenance, and use of safety treatments requested by a public authority or rail carrier to deter trespassing on railroad property at a place other than a public crossing.

SB 2303/2963: Local Road; Police Vehicle

Sen. Dale Fowler

Synopsis: Amends the Illinois Hazardous Materials Transportation Act. Defines "Local Road" as any roadway, except for (i) a highway with 3 or more lanes, or (ii) an interstate highway. Amends the Illinois Vehicle Code. Adds recreational off-highway vehicles, all-terrain vehicles, watercraft, and aircraft to the definition of a "police vehicle". Effective immediately. **SB 2963** defines a "Local road" as any State roadway, except for (i) a highway with 4 or more lanes, or (ii) an interstate highway. Effective immediately.

SB 3183: Rules of Road – Bicycles

Sen. Pat McGuire

Synopsis: Amends the Illinois Highway Code. Provides that, in and within one mile of an urban area, the Department of Transportation shall establish and solely fund bicycle and pedestrian ways in conjunction with the construction, reconstruction, or other change of any State transportation facility. Effective immediately.

SB 3555: Bicycle Pedestrian Ways

Sen. John Curran

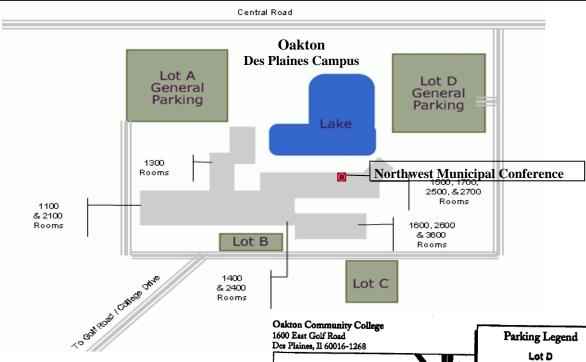
Synopsis: Amends the Bicycles Article under the Rules of the Road Chapter of the Illinois Vehicle Code. Provides that a person riding a bicycle upon a roadway in the State may treat: a stop sign as a yield sign; and a red light as a stop sign.



Northwest Municipal Conference

Visitor's Parking Permit

(Lot D) Please place on your dashboard



Via Tri-State Tollway (I-294)

From North: Exit at Golf Road. Turn left at the end of the exit ramp. Turn right at the traffic light (Golf Road). Turn right at the first traffic light (College Drive).

From South: Take the Dempster West exit. Turn right on Rand Road (Route 12) to River Road (Route 45). Take River Road north to Golf Road. Turn right on Golf to the first traffic light (College Drive) and turn left.

Via the Kennedy Expressway

Take the Kennedy Expressway to the Tri-State Tollway (I-294 to Milwaukee). Exit at Dempster West and follow the directions (from South) above.

